

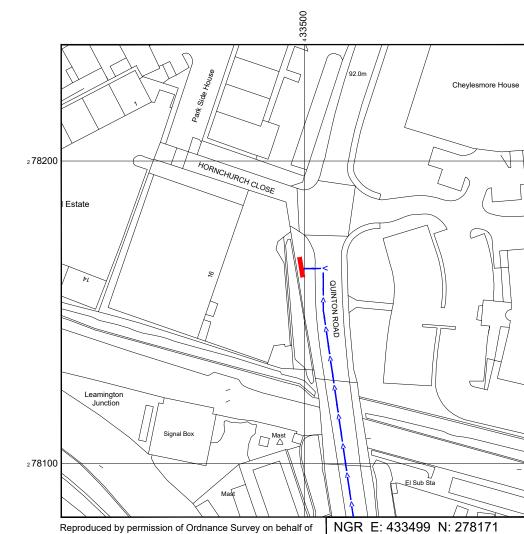
Reproduced by permission of Ordnance Survey on behalf of the Controller of Her Majesty's Stationery Office All rights reserved. © Crown Copyright licence no. 100062043

SITE AREA PLAN

⁰ 1:50,000 ^{1km}



SITE PHOTOGRAPH



Reproduced by permission of Ordnance Survey on behalf of the Controller of Her Majesty's Stationery Office All rights reserved. © Crown Copyright licence no. 100062043

SITE LOCATION PLAN

1:1250 25m



GOOGLE MAPS QR CODE

GOOGLE MAPS - https://goo.gl/maps/9an4egXfg9Bj9S5f9

GOOGLE STREETVIEW - https://goo.gl/maps/Bn39hdnKiuG88S6T6

V 1.8

10mm -

NOTES:

1. ALL DIMENSIONS IN MM UNLESS OTHERWISE NOTED.

DIRECTIONS TO SITE:

Head north-west on M45. At Thurlaston Interchange, take the 1st exit onto Coventry Rd/A45. At Memorial Island, take the 2nd exit onto London Rd/A45. At the roundabout, take the 2nd exit and stay on London Rd/A45. At Tollbar End, take the 3rd exit onto London Rd/B4110. At the roundabout, take the 1st exit and stay on London Rd/B4110. At the roundabout, take the 2nd exit onto London Rd/A4082. At the roundabout, take the 2nd exit onto London Rd/A4114. Turn left onto Daventry Rd. At the roundabout, take the 2nd exit onto Quinton Rd. Follow Quinton Road and site location is on the left hand side.

Site Provider's Property Boundary: Access Route To Site

Access Route

Master:	MBNL / EE:	Project:	Purpose of Issue:	Issue
M006	MBNL	3UK DNSW	Planning	F
Date:	28/07/2023	Revision / Upgrade Description:		
Drawn:	CDN	Pole and cabinets colour amended	i	
Checked:	DH			
Approved:	SD			_
Master:	MBNL / EE:	Project:	Purpose of Issue:	Issue
M005	MBNL	3UK DNSW	Planning	E
Date:	19/06/2023	Revision / Upgrade Description:		
Drawn:	CDN	Pole location amended		
Checked:	DH			
Approved:	SD			
Master:	MBNL / EE:	Project:	Purpose of Issue:	Issue
M004	MBNL	3UK DNSW	Planning	D
Date:	18/06/2021	Revision / Upgrade Description:		
Drawn:	PS	Address Revised		
Checked:	DH			
Approved:	SD			
Master:	MBNL / EE:	Project:	Purpose of Issue:	Issue
M003	MBNL	3UK DNSW	Planning	C
Date:	07/05/2021	Revision / Upgrade Description:		
Drawn:	PS	Visplay Drawing Added		
Checked:	DH			
Approved:	SD			

Networks (UK)

Limited

Green Park 450 Longwater Avenue Reading RG30 3UR

WHP Telecoms

Low Fields Avenue, Leeds

Unit 1 Maple Park,

Tel: 01133023550 e-mail: info@whptelecoms.com

LS12 6HH

Design Consultant & Principal Contractor:



Site Name: QUINTON ROAD STREETWORKS

Site ID:

COV11086

Address: QUINTON ROAD, CHEYLESMORE, COVENTRY, WEST MIDLANDS COMBINED AUTHORITY, WEST MIDLANDS, ENGLAND, CV3 5FE

002 SITE LOCATION PLAN

3UK DNSW

nose of Issu

EE Cell ID

r Drawing N

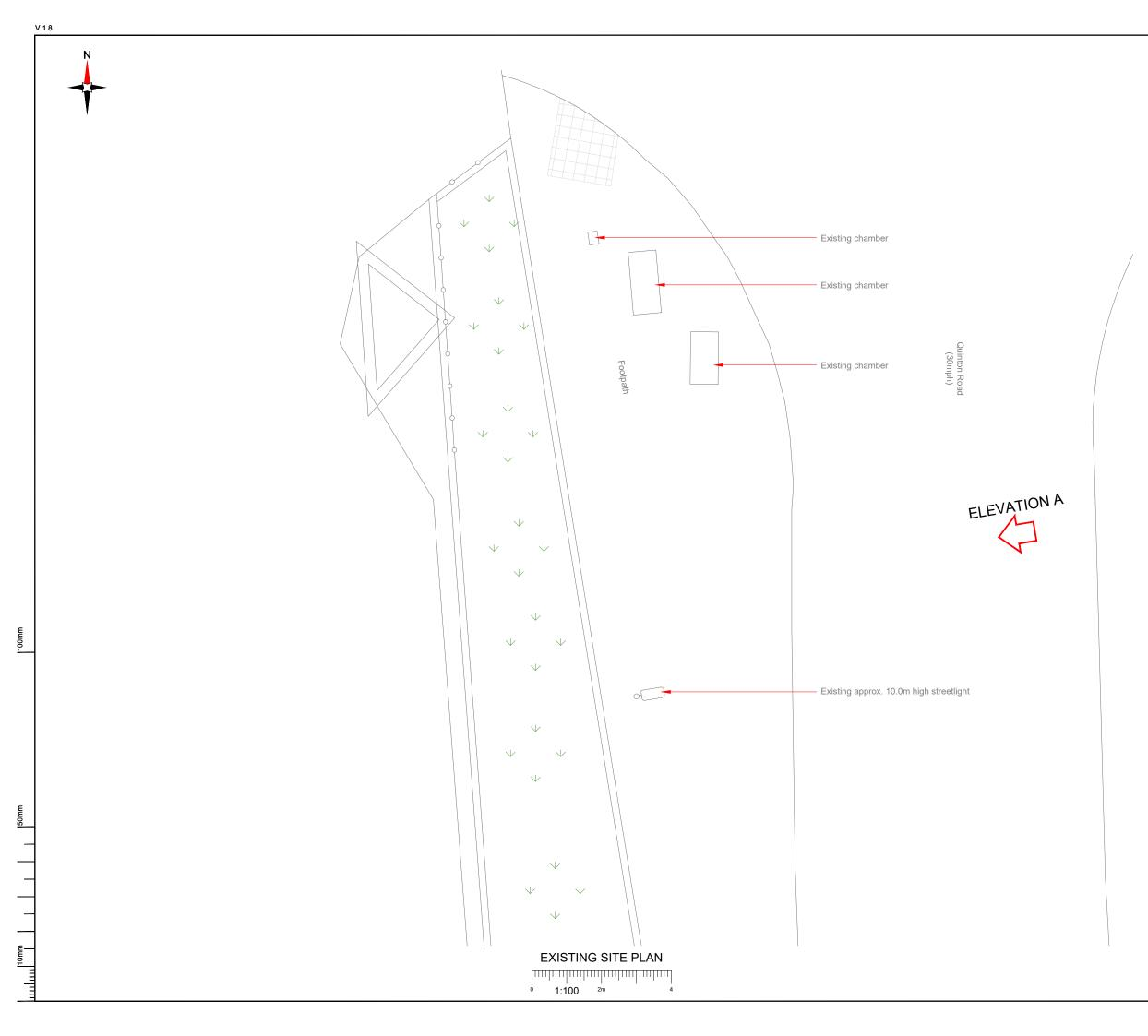
PLANNING MBNL Cell ID

68359 COV179

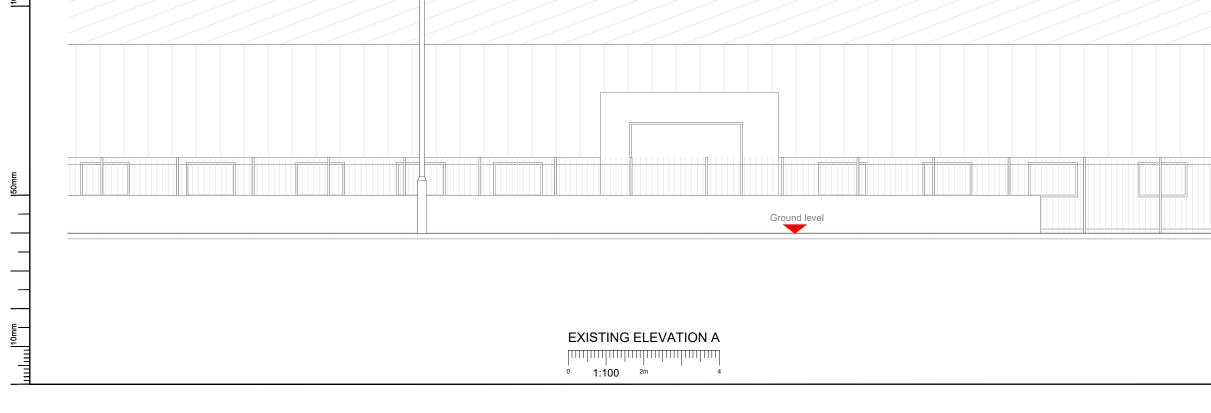
Cell ID CV0060

COV11086_M006

F



NOTES					
1. /	ALL DIMENS	IONS IN MM UNLESS O	THERV	VISE NOTED.	
Master:	MBNL/EE:	Project:		Purpose of Issue:	Issue:
M006 Date:	MBNL 28/07/2023	3UK DNSW Revision / Upgrade Description:		Planning	F
Drawn: Checked:	CDN DH	Pole and cabinets colour am	ended		
Approved: Master:	SD MBNL / EE:	Project:		Purpose of Issue:	Issue:
M005 Date:	MBNL 19/06/2023	3UK DNSW Revision / Upgrade Description:		Planning	E
Drawn: Checked:	CDN DH	Pole location amended			
Approved: Master:	SD MBNL / EE:	Project:		Purpose of Issue:	Issue:
M004 Date:	MBNL 18/06/2021	3UK DNSW Revision / Upgrade Description:		Planning	D
Drawn: Checked:	PS DH	Address Revised			
Approved: Master:	SD MBNL / EE:	Project:		Purpose of Issue:	Issue:
M003 Date:	MBNL 07/05/2021	3UK DNSW Revision / Upgrade Description:		Planning	C
Drawn: Checked:	PS DH	Visplay Drawing Added			
Approved:	SD	CK Hutchi			
		•••••			
		Networks (UK)	
		Limited			
		Green Park 450 Longwater Ave	enue		
		Reading RG30 3UR			
Design C	onsultant & F	Principal Contractor:			
		WHP T	elec	oms	
		Unit 1 Ma Low Field		ark, nue, Leeds	
		LS12 6H		1100, 20000	
		Tel: 0113	30235	550	
		WHP e-mail: info	o@wh	ptelecoms.cc	m
Site Nam					
	QUINT	ON ROAD STR	(EE]	WORKS	5
Site ID:		COV110	98		
A al d = -		000110	00		
Address:		ON ROAD, CHE	EYLE	ESMORE	Ξ,
		COVENTR	Υ,		
WES		ANDS COMBI			RITY,
	WES	T MIDLANDS, CV3 5FE		JAND,	
		CV3 DEE			
Title:	100) EXISTING SI	TE F	LAN	
Project:					
		3UK DNSV	N		
Purpose of		PLANNIN	IG		
	EE Cell ID: 8359	MBNL Cell ID: COV179	,	CV00	
Master Drav					ssue:
	C	COV11086_M006			F

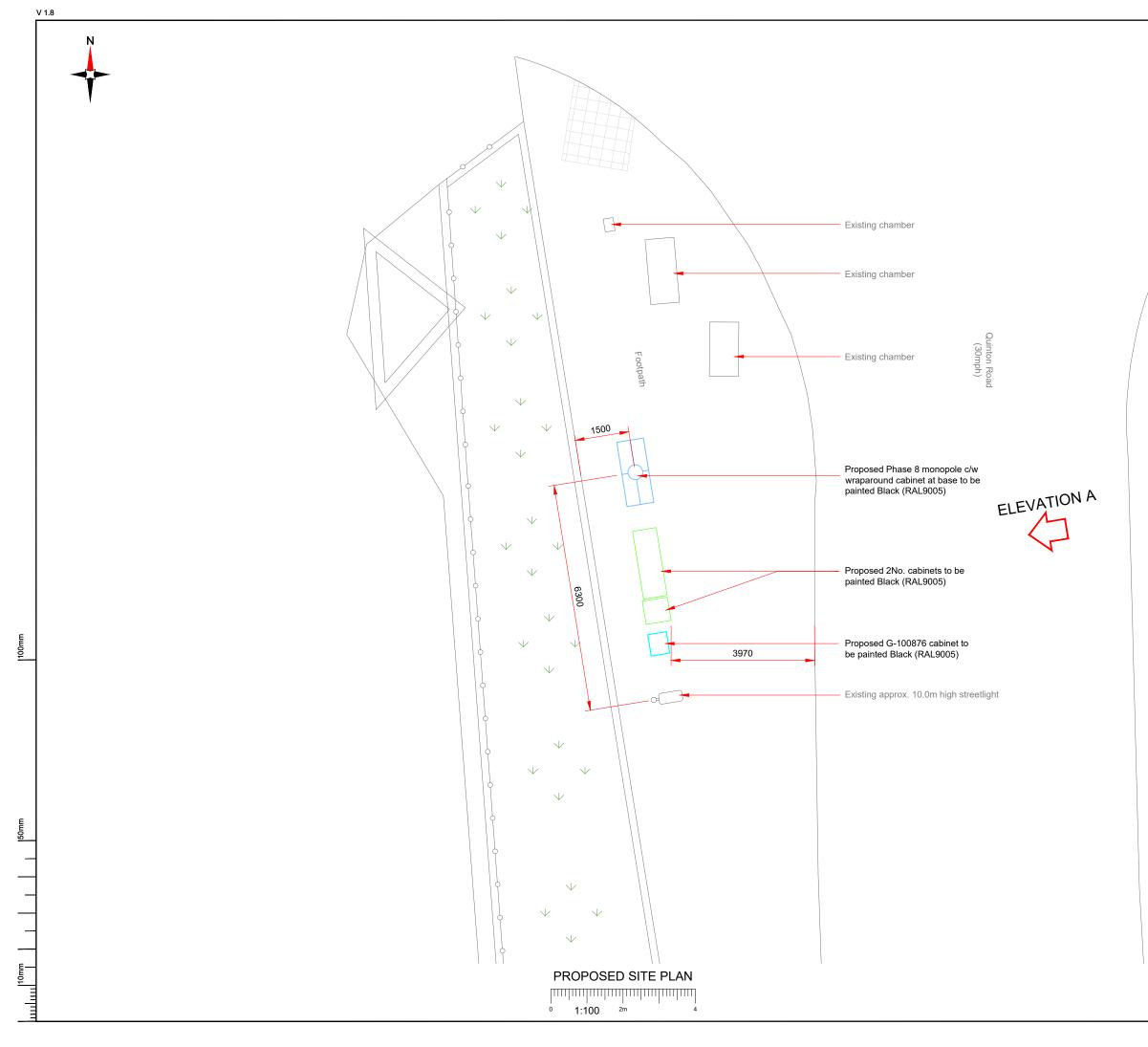


Approx. Roof Level 8m AGL

 \bigcirc

Existing approx. 10.0m high streetlight -

NOTES	S:			
1.	ALL DIMENS	IONS IN MM UNLESS O	THERWISE NOTED).
Master:	MBNL / EE:	Project:	Purpose of Issue:	Issue:
Date:	MBNL 28/07/2023	3UK DNSW Revision / Upgrade Description:	Planning	F
Drawn: Checked: Approved:	CDN DH SD	Pole and cabinets colour am	ended	
Master: M005	MBNL / EE:	Project: 3UK DNSW	Purpose of Issue: Planning	Issue:
Date: Drawn:	19/06/2023 CDN	Revision / Upgrade Description: Pole location amended	6	
Checked: Approved: Master:	DH SD MBNL / EE:	Project:	Purpose of Issue:	Issue:
M004	MBNL	3UK DNSW	Purpose of Issue: Planning	D
Date: Drawn: Checked:	18/06/2021 PS DH	Revision / Upgrade Description: Address Revised		
Approved: Master:	SD MBNL / EE:	Project:	Purpose of Issue:	Issue:
M003 Date:	MBNL 07/05/2021	3UK DNSW Revision / Upgrade Description:	Planning	C
Drawn: Checked:	PS DH	Visplay Drawing Added		
Approved:	SD	CK Hutchi	son	
		Networks (
		Limited	01()	
		Green Park		
		450 Longwater Ave Reading	enue	
Design C	consultant & F	RG30 3UR Principal Contractor:		
Designe	onsulant a r		elecoms	
		Unit 1 Ma	ple Park,	
		LS12 6H	ls Avenue, Leeds H	5
		Tel: 0113	3023550	
		WHP e-mail: info	o@whptelecoms.c	om
Site Nam		ON ROAD STR		s
	GOINT			5
Site ID:		COV110	86	
Address:				
		ON ROAD, CHE COVENTR		⊏,
WES		ANDS COMBI	NED AUTHO	DRITY,
	WES	T MIDLANDS,		
		CV3 5FE		
Title:	150 I	EXISTING ELE	VATION A	
Project:		3UK DNSV	N	
Purpose of	Issue:	PLANNIN	G	
	EE Cell ID: 8359	MBNL Cell ID: COV179		060
Master Drav		0001/3		Issue:
	-	COV11086_M006		F

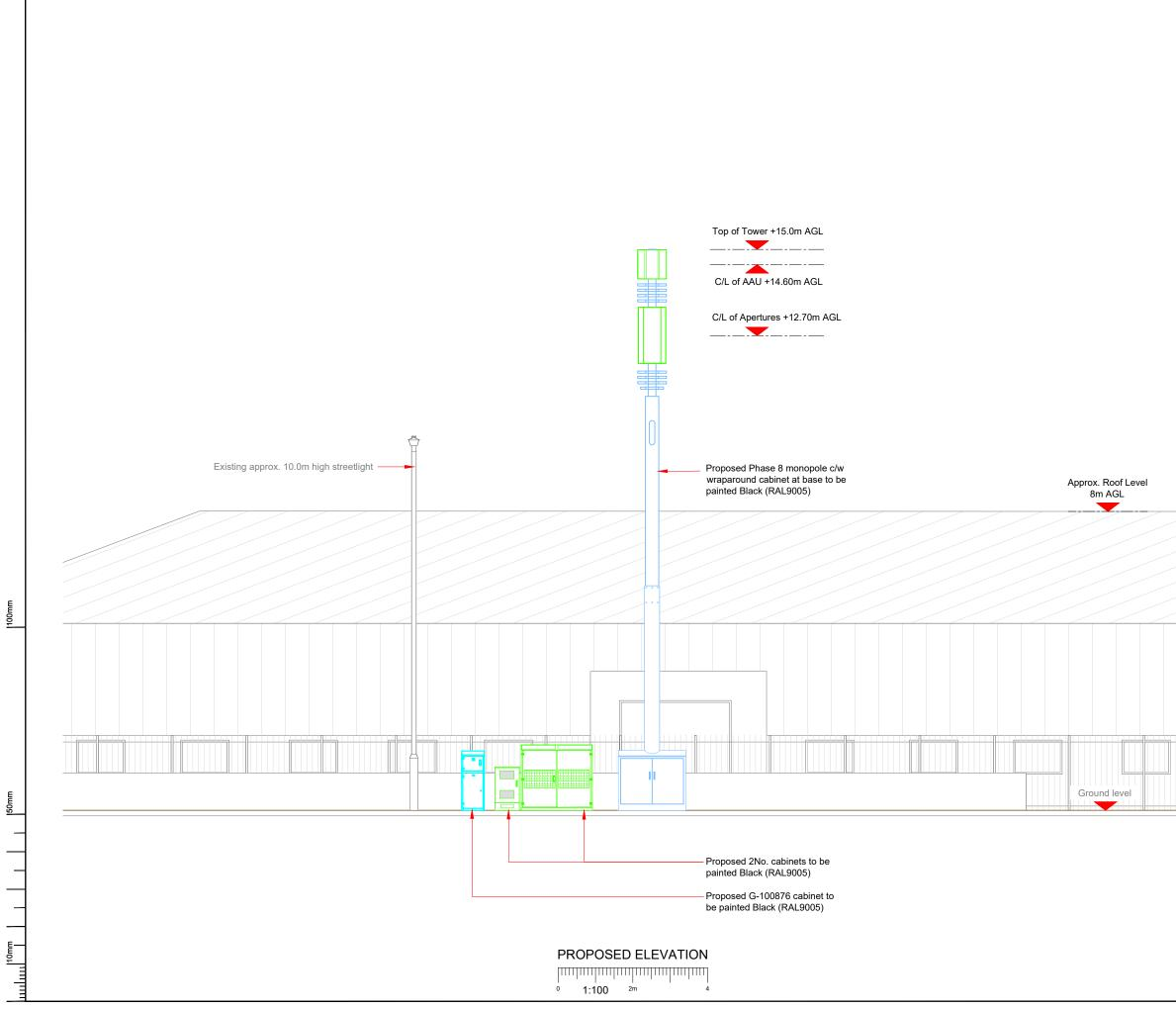


Antenna Aperture ID	Proposed 4G/5G Bearing	
A1	10°	
A2	10°	
B1	130°	
B2	130°	
C1	250°	
C2	250°	

NOTES:

1. ALL DIMENSIONS IN MM UNLESS OTHERWISE NOTED.

Master:	MBNL / EE:	Project:		se of Issue:	Issue:
M006 Date:	MBNL 28/07/2023	3UK DNSW Revision / Upgrade Description:	Pla	nning	F
Drawn: Checked: Approved:	CDN DH SD	Pole and cabinets colour ame	ended		
Master: M005	MBNL/EE: MBNL	Project: 3UK DNSW		se of Issue: nning	Issue:
Date: Drawn: Checked:	19/06/2023 CDN DH	Revision / Upgrade Description: Pole location amended			
Approved: Master:	SD MBNL / EE:	Project:	Purpo	se of Issue:	Issue:
M004	MBNL 18/06/2021	3UK DNSW Revision / Upgrade Description:	Pla	nning	D
Drawn: Checked:	PS DH	Address Revised			
Approved: Master: M003	SD MBNL / EE: MBNL	Project:		se of Issue:	Issue:
Date: Drawn:	07/05/2021	3UK DNSW Revision / Upgrade Description: Visplay Drawing Added	Pia	nning	C
Drawn: Checked: Approved:	PS DH SD	Visplay Drawing Added			
		CK Hutchis Networks (Limited Green Park 450 Longwater Avec Reading RG30 3UR	UK)		
		WHP T Unit 1 Ma Low Field LS12 6HH Tel: 0113 e-mail: info	ple Park, s Avenue I 3023550	e, Leeds	
Site Nam		ON ROAD STR	EETW	ORK	S
Site ID:		COV110	86		
Address:	QUINTO ST MIDL	ON ROAD, CHE COVENTR` ANDS COMBIN T MIDLANDS, I CV3 5FE	Y, IED A	UTHO	
Title:	210	PROPOSED S	ITE PL	AN	
Project:		3UK DNSV	V		
Purpose of		PLANNIN	G		
6	EE Cell ID: 8359	MBNL Cell ID: COV179		CV0	
Master Dra	-	COV11086_M006			Issue: F



Antenna Aperture ID	Proposed 4G/5G Bearing
A1	10°
A2	10°
B1	130°
B2	130°
C1	250°
C2	250°

NOTES:

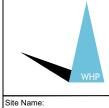
1. ALL DIMENSIONS IN MM UNLESS OTHERWISE NOTED.

M006 Date:	MBNI		Purpose of Issue:	Issue
Date:	IVIDINL	3UK DNSW	Planning	F
	28/07/2023	Revision / Upgrade Description:		
Drawn:	CDN	Pole and cabinets colour amend	led	
Checked:	DH			
Approved:	SD			
Master:	MBNL / EE:	Project:	Purpose of Issue:	Issue
M005	MBNL	3UK DNSW	Planning	E
Date:	19/06/2023	Revision / Upgrade Description:		-
Drawn:	CDN	Pole location amended		
Checked:	DH			
Approved:	SD			
Master:	MBNL / EE:	Project:	Purpose of Issue:	Issue
M004	MBNL	3UK DNSW	Planning	D
Date:	18/06/2021	Revision / Upgrade Description:		
Date: Drawn:	PS	Revision / Upgrade Description: Address Revised		
	PS DH			
Drawn:	PS DH SD	Address Revised		
Drawn: Checked:	PS DH		Purpose of Issue:	Issue
Drawn: Checked: Approved: Master:	PS DH SD	Address Revised	Purpose of Issue: Planning	lssue C
Drawn: Checked: Approved: Master:	PS DH SD MBNL / EE:	Address Revised Project:		
Drawn: Checked: Approved: Master: M0003	PS DH SD MBNL / EE: MBNL	Address Revised Project: 3UK DNSW		
Drawn: Checked: Approved: Master: M0003 Date:	PS DH SD MBNL / EE: MBNL 07/05/2021	Address Revised Project: 3UK DNSW Revision / Upgrade Description:		

Limited

Green Park 450 Longwater Avenue Reading RG30 3UR

Design Consultant & Principal Contractor:



WHP Telecoms Unit 1 Maple Park,

Low Fields Avenue, Leeds LS12 6HH

Tel: 01133023550 e-mail: info@whptelecoms.com

QUINTON ROAD STREETWORKS

Site ID:

COV11086

Address: QUINTON ROAD, CHEYLESMORE, COVENTRY, WEST MIDLANDS COMBINED AUTHORITY, WEST MIDLANDS, ENGLAND, CV3 5FE

260 PROPOSED ELEVATION

3UK DNSW

Purpose of Issue

EE Cell ID:

PLANNING

MBNL Cell ID: 68359 COV179

ster Drawing No:

COV11086_M006

Cell ID: CV0060

F